MAYOR OF LONDON



What is the GLA doing to promote SuDS in London – Holly Smith

MAYOR OF LONDON

SuDS Retrofit Map

View locations of retrofit SuDS around London

https://apps.london.gov.uk/suds/

LONDON STRATEGIC SUDS PILOT (LSSP)

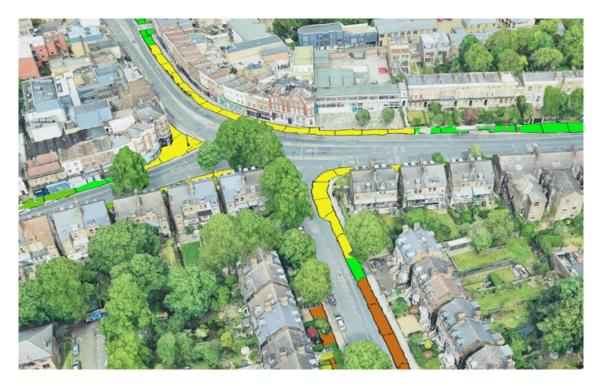


London strategic SuDS pilot study - putting the street at the heart of flooding

LONDON STRATEGIC SUDS PILOT (LSSP)

How can this work for you? Delivering more for less

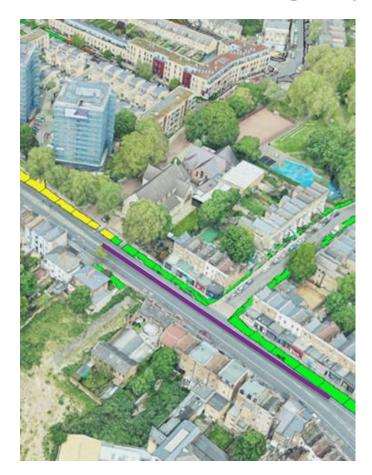
https://www.lotag.co.uk/london-strategic-suds-pilot-study





GLA INFRASTRUCTURE MAPPING APPLICATION (IMA)

Retrofit SuDs in the highway







https://www.london.gov.uk/what-we-do/better-infrastructure/data-and-innovation-tools/infrastructure-mapping-application

CLIMATE RESILIENT SCHOOLS





Working with up to 100 schools



SuDS Rain planters at the end of downpipes



Thames Water Smarter Business Visits to improve water efficiency



Climate adaptation education resources linked to monitoring of the SuDS rain planters




Be-spoke climate adaptation plans

GREEN AND RESILIENT SPACES

Large scale, innovative enhancements to green and blue spaces



This project aims to create new wetlands and swales to help with drainage issues, which will also help tackle flooding downstream.



A series of inter-linked projects across the Pinkwell ward, it aims to reduce flood risk and alleviate pollution to water courses, improving and creating habitats.



Ten miles of green highways for bees, butterflies and other pollinators. It also help better manage rainwater through SuDS, improve walking routes, and create natural play opportunities.

GRS: www.london.gov.uk/what-we-do/environment/parks-green-spaces-and-biodiversity/green-and-resilient-spaces-fund
Grow Back Greener: https://www.london.gov.uk/what-we-do/environment/parks-green-spaces-and-biodiversity/grow-back-greener

MAYOR OF LONDON

Thank you for listening!

Any questions?

Holly.Smith@london.gov.uk